Figure 3-1. Photo Location 1. West Alternative Crossing of SR14 (from SR-14 near Dalles Mountain Road, Looking west, 0.2 mile east of line crossing)





Photo Location 1, continued. West Alternative Crossing of SR14 (from SR-14 near Dalles Mountain Road, Looking west, 0.2 mile east of line crossing)



Figure 3-2. Photo Location 2. West Alternative in Columbia Hills State Park (from Dalles Mountain Road, Looking South)







Photo Location 2, continued. West Alternative in Columbia Hills State Park (from Dalles Mountain Road, Looking South)






Figure 3-3. Photo Location 3. West Alternative in Columbia Hills State Park (from Dalles Mountain Road, Looking East)





Photo Location 3, continued. West Alternative in Columbia Hills State Park (from Dalles Mountain Road, Looking East)





Figure 3-4. Photo Location 4. West Alternative at Klickitat Trailhead (Looking West)





Photo Location 4, continued. West Alternative at Klickitat Trailhead (Looking West)





Figure 3-5. Photo Location 5. West or Middle Alternative near Little Klickitat River (from Esteb Road, Looking Northwest toward Mt. Adams)

Existing View: from Esteb Road 0.66 mile north of Horseshoe Bend Road



Simulated View: Single-Circuit Option



Figure 3-6. Photo Location 6. West, Middle or East Alternative Heading North toward Knight Substation Sites (from Horseshoe Bend Road, Looking Northwest toward Mt. Adams)

Existing View: from Horseshoe Bend Road at Crafton Road



Simulated View: Single-Circuit Option



Figure 3-7. Photo Location 7. West, Middle or East Alternative Approaching Knight Substation Sites (from Knight Road, Looking Southwest)





Photo Location 7, continued. West, Middle or East Alternative Approaching Knight Substation Sites (from Knight Road, Looking Southwest)



Figure 3-8. Photo Location 8. Middle or East Alternative Crossing of Columbia River (from Celilo Park Looking West; 1.15 miles from line crossing)






Photo Location 8, continued. Middle or East Alternative Crossing of Columbia River (from Celilo Park Looking West; 1.15 miles from line crossing)




Figure 3-9. Photo Location 9. Middle or East Alternative along Columbia Hills (from Celilo Park, Looking North)





Photo Location 9, continued. Middle or East Alternative along Columbia Hills (from Celilo Park, Looking North)



Figure 3-10. Photo Location 10. Middle or East Alternative Crossing of SR14 (from SR14 Looking West; 0.12 mile from crossing)





Photo Location 10, continued. Middle or East Alternative Crossing of SR14 (from SR14 Looking West; 0.12 mile from crossing)



Figure 3-11. Photo Location 11. East Alternative along Columbia Hills (from SR14 at Wishram Road, Looking Northwest)





Photo Location 11, continued. East Alternative along Columbia Hills (from SR14 at Wishram Road, Looking Northwest)

